

Planning Committee

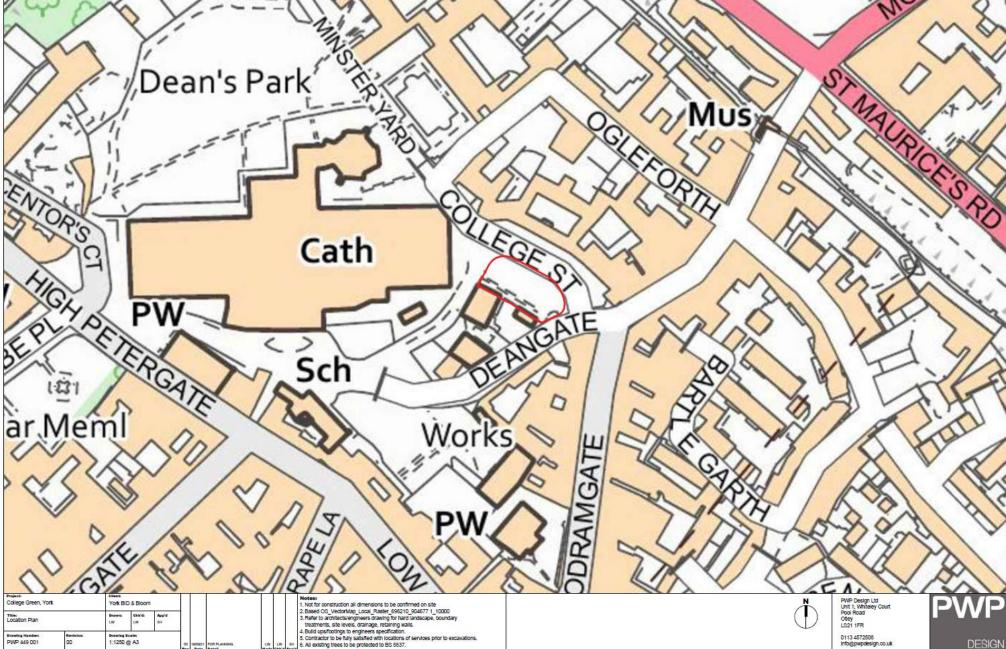
To be held on Thursday 2nd December 2021

21/01980/FUL – College Green, Minster Yard, York

Landscaping works including provision of seating and stepping stones



Site Location Plan





00 Rev		FOR PLANNING Betail	LW Made	LW		Based OS, VectorMap, Local Raster, 569210, 904677 1, 10000 Rafer to architeck/sergineers drawing for hard landscape, boundary treatments, site levels, drainage, retaining walls. Build upstrottings to engineers specification. Contractor to be fully satisfied with locations of services prior to excavations. All existing trees to be protected to BS 5837.
-----------	--	------------------------	------------	----	--	---

College Green – View North West





College Green/St Williams College – View North East



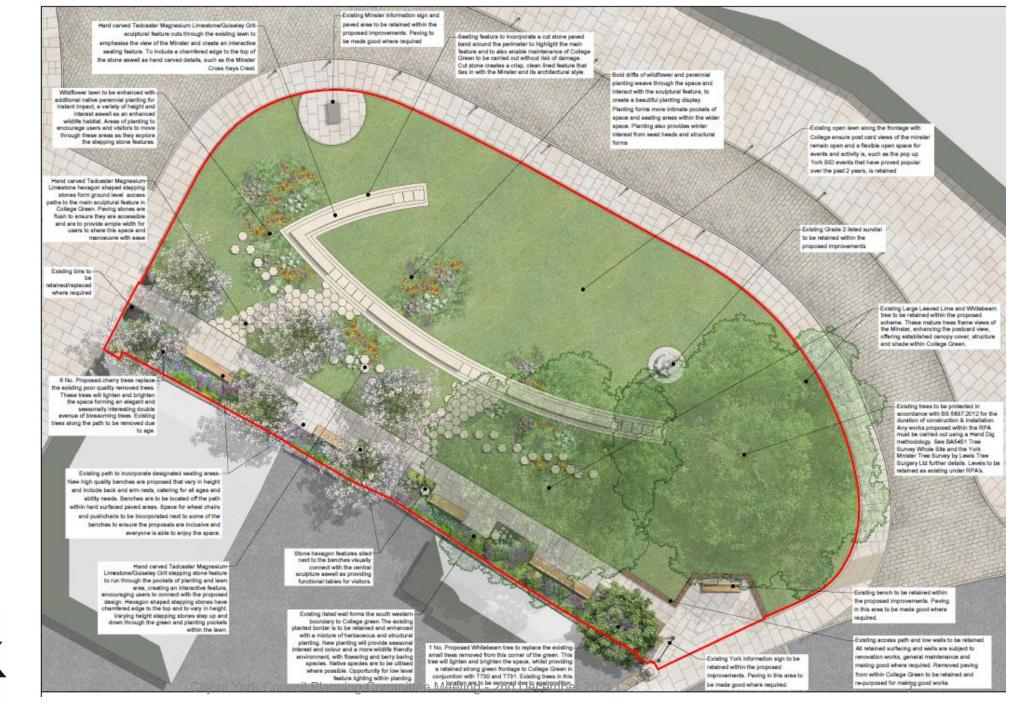


Existing Footpath – View Toward Goodramgate/Deangate



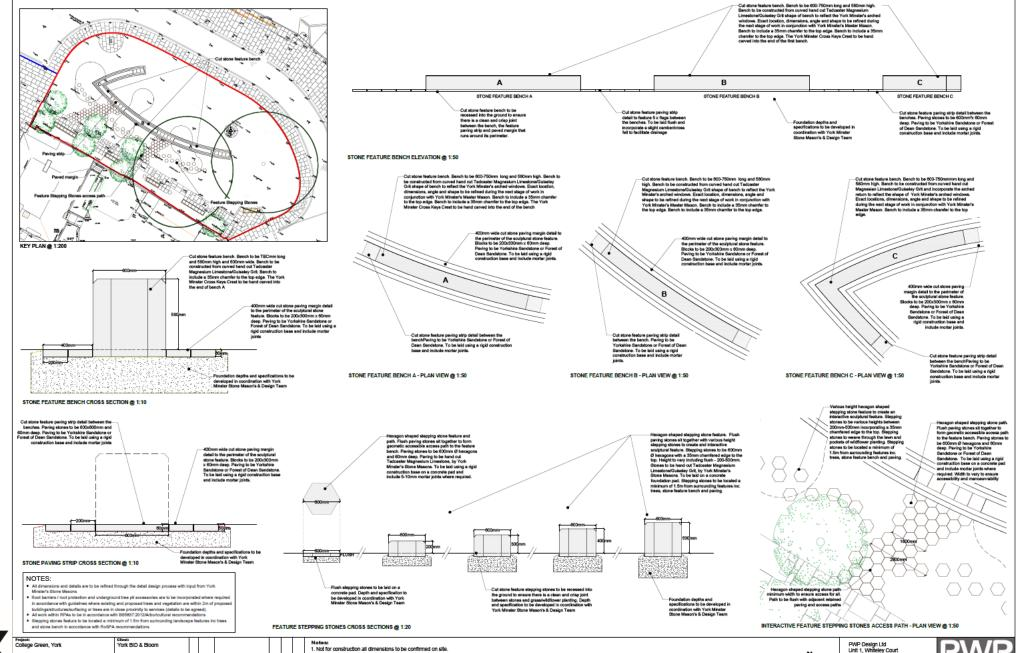


Proposed Illustrative Landscaping





Proposed Plans and Sections





VARIES@A1

PWP 449 004

2. Based on PWP 449 003 Outline Landscape Masterplan & Topographical Survey QD 1371 / 01 by Russell Geomatics Ltd



LS21 1FR 0113 4572508

DESIGN